Macon County Parcel Information GOODMAN, JEFFNER M TRUSTEE

315 ARAPAHOE AVE **APT 304**

BOULDER CO 80302-5866

Property Address

MOSS RIDGE RD MOSS RIDGE

Tax ID: TaxID

PIN: 7533320750

Acreage: 12 Elevation: 3326 Topo Desc: ROLLING

Utilities:

Deed Ref: Q-37/2181

Date Recorded: DATE_RECORDED_STRING

Sale Price: \$0

Building Value: \$0

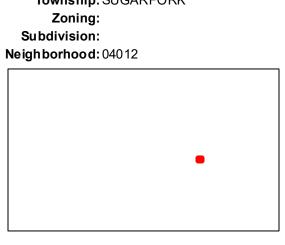
Land Value: \$76,760

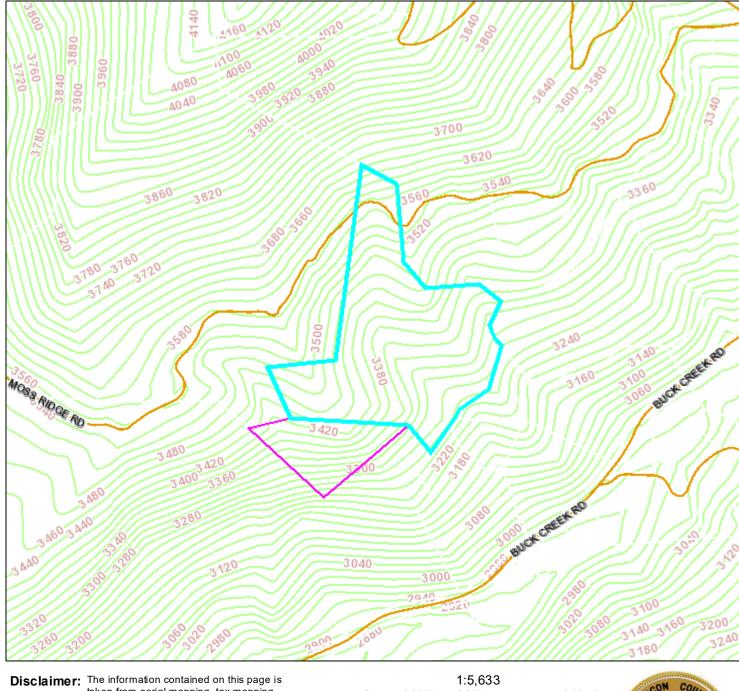
Deferment: \$0 Exemption:

Assessed Value: \$76,760 **Last Appraisal**: 12/6/2022

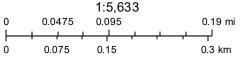
Fire District: CULLASAJA FIRE DISTRICT

Township: SUGARFORK





taken from aerial mapping, tax mapping, and public records and is NOT to be construed or used as a survey or 'legal description'. Only a licensed professional land surveyor can legally determine precise locations, elevations, length and direction of a line, and areas.



January 29, 2025

